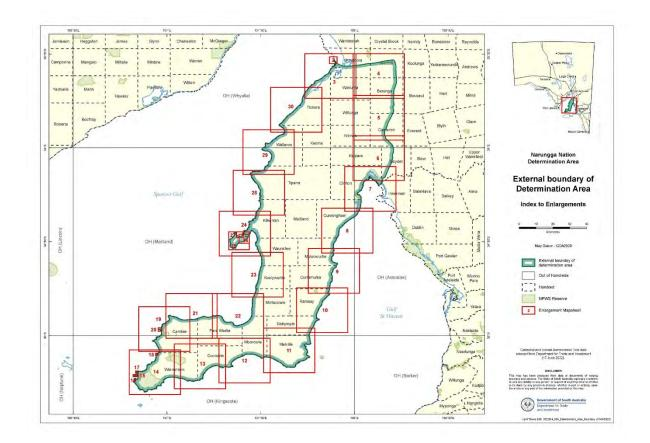
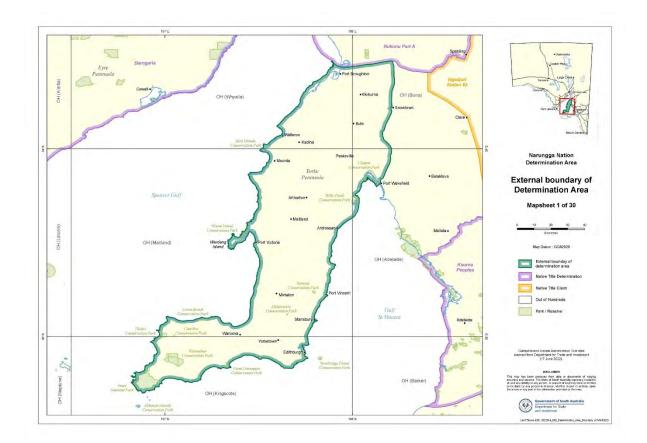
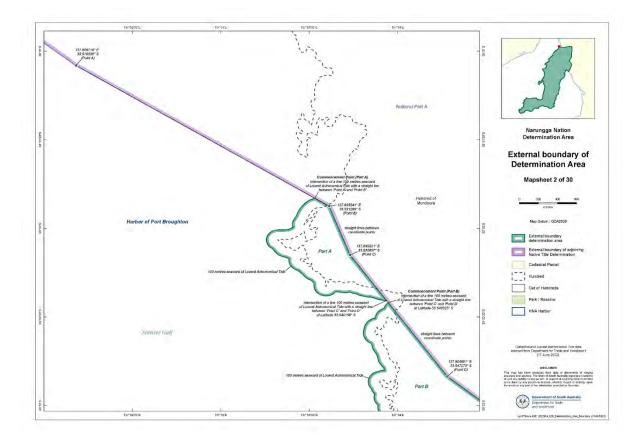
SCHEDULE 2 – MAPS



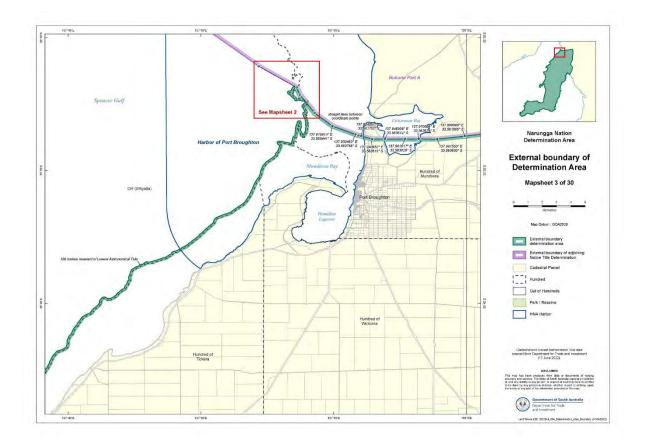
Part A – Map of the External Boundaries of the Determination Area

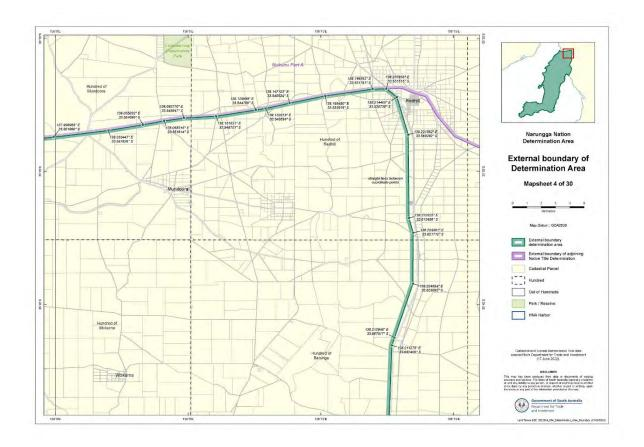
NNTR attachment: SCD2023/002 Schedule 2 - Part A, Map of the External Boundaries of the Determination Area Page 2 of 16, A4, 14/03/2023

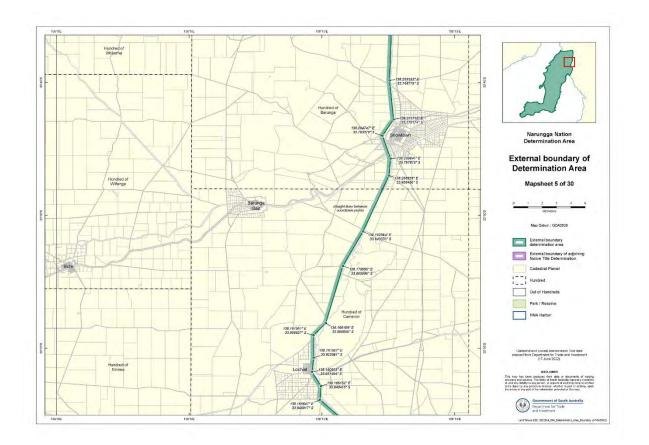


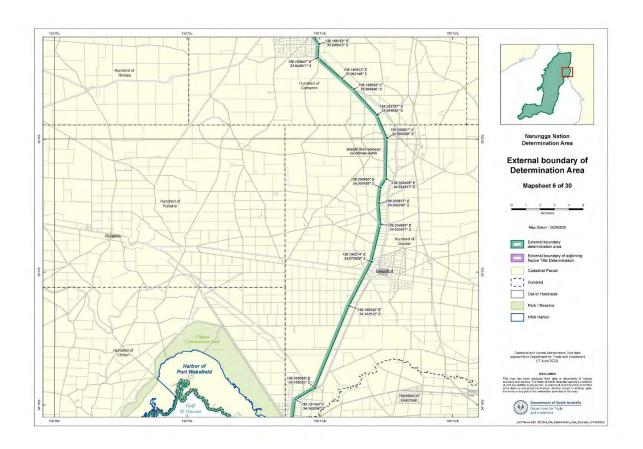


NNTR attachment: SCD2023/002 Schedule 2 - Part A, Map of the External Boundaries of the Determination Area Page 3 of 16, A4, 14/03/2023

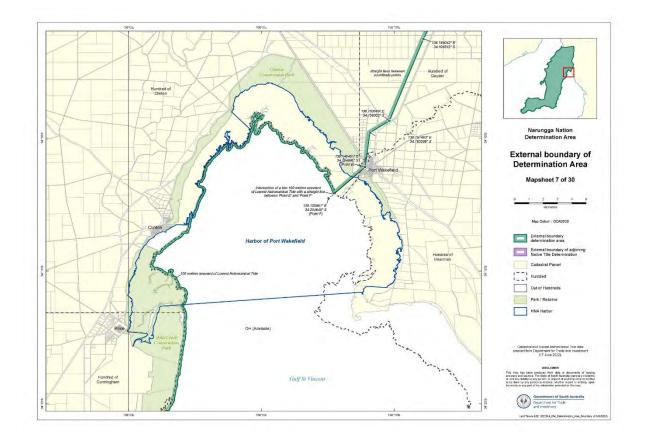


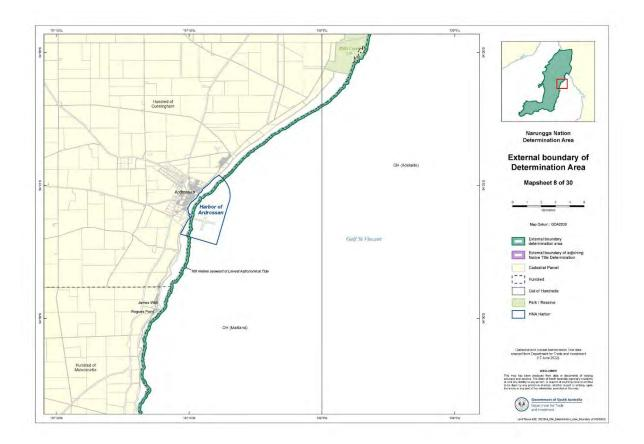




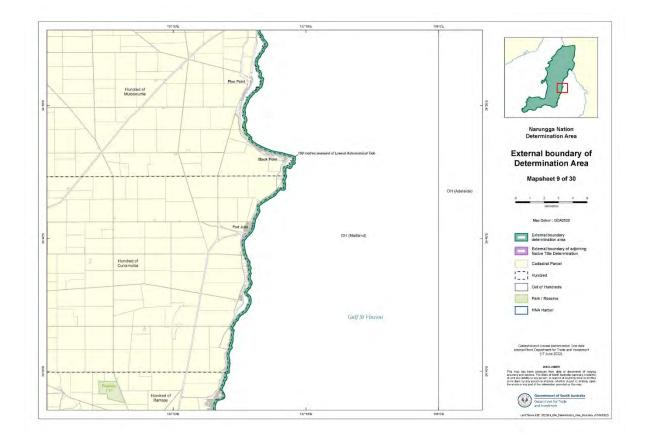


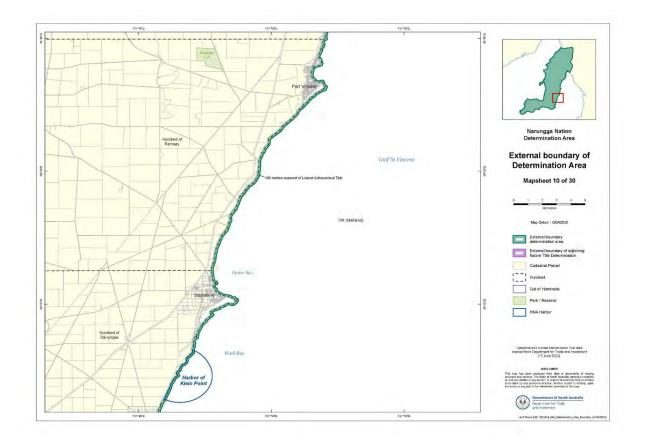
NNTR attachment: SCD2023/002 Schedule 2 - Part A, Map of the External Boundaries of the Determination Area Page 5 of 16, A4, 14/03/2023



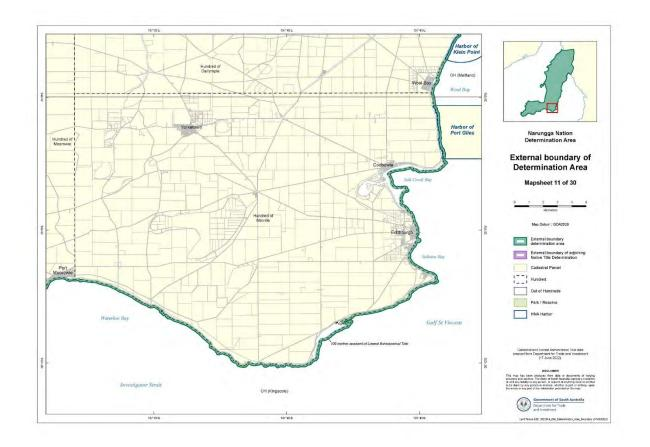


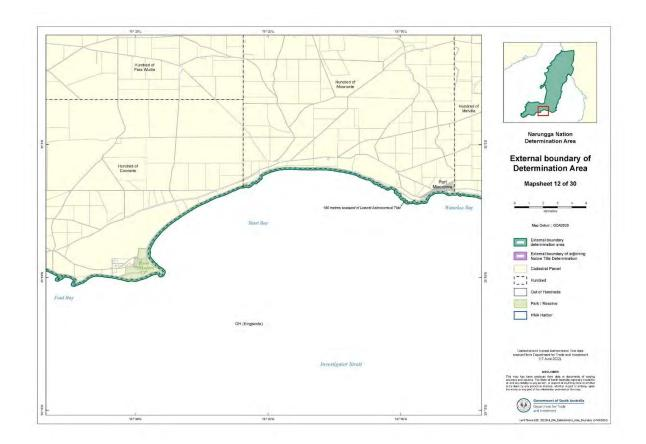
NNTR attachment: SCD2023/002 Schedule 2 - Part A, Map of the External Boundaries of the Determination Area Page 6 of 16, A4, 14/03/2023



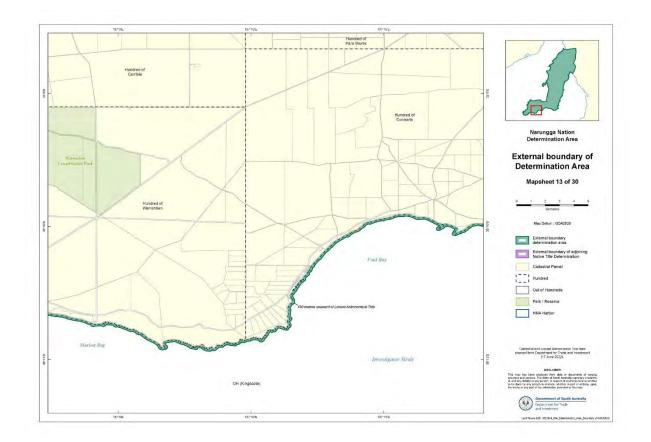


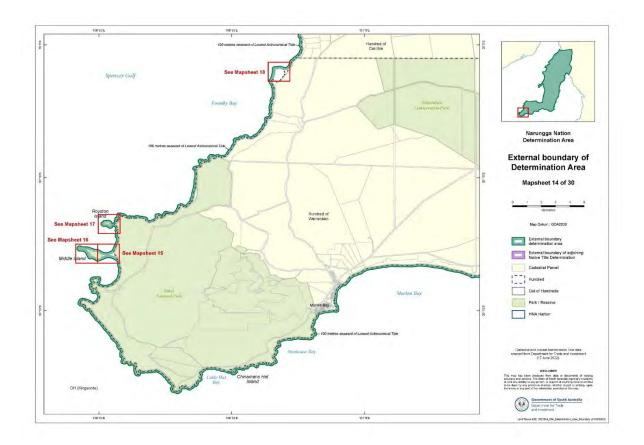
NNTR attachment: SCD2023/002 Schedule 2 - Part A, Map of the External Boundaries of the Determination Area Page 7 of 16, A4, 14/03/2023



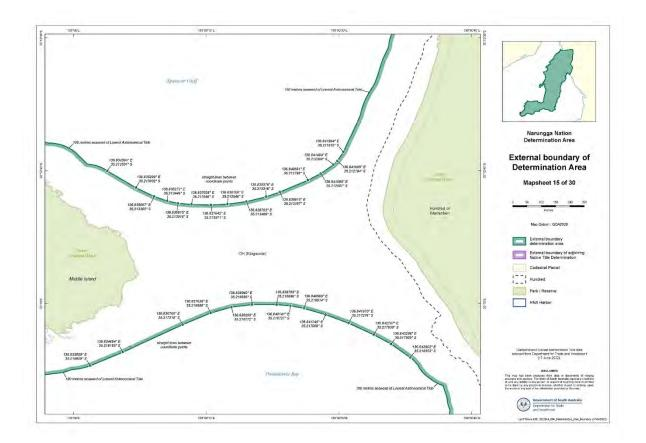


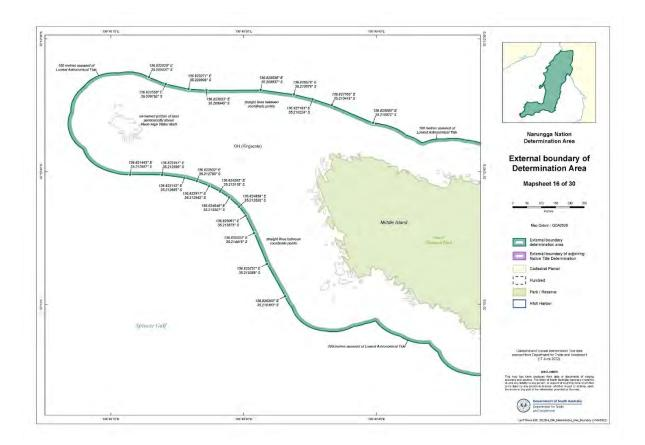
NNTR attachment: SCD2023/002 Schedule 2 - Part A, Map of the External Boundaries of the Determination Area Page 8 of 16, A4, 14/03/2023



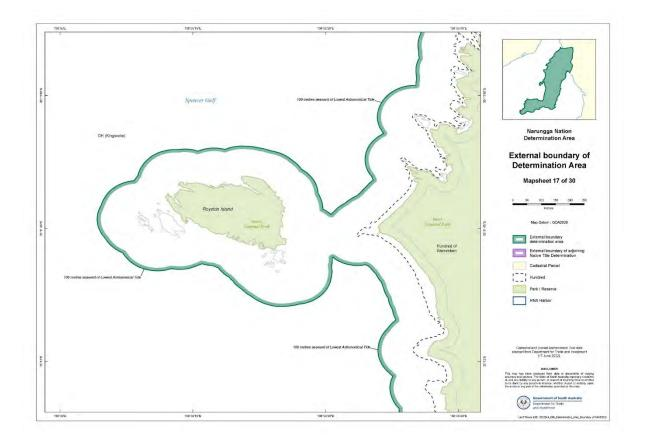


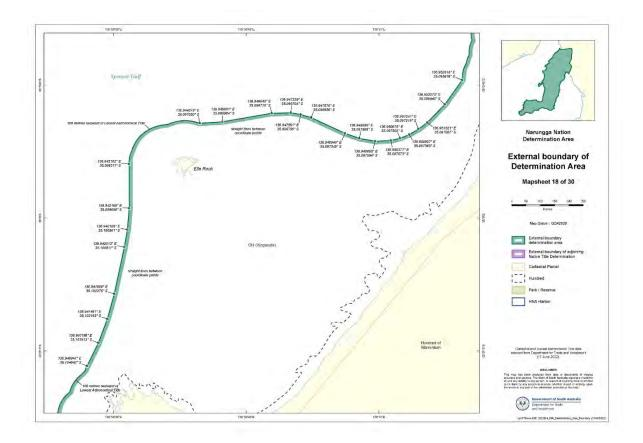
NNTR attachment: SCD2023/002 Schedule 2 - Part A, Map of the External Boundaries of the Determination Area Page 9 of 16, A4, 14/03/2023



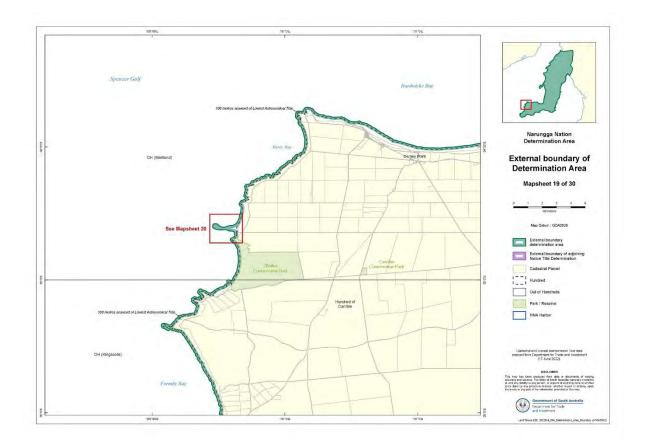


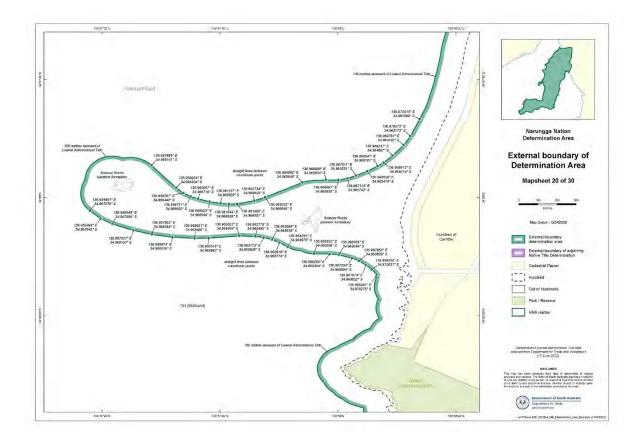
NNTR attachment: SCD2023/002 Schedule 2 - Part A, Map of the External Boundaries of the Determination Area Page 10 of 16, A4, 14/03/2023



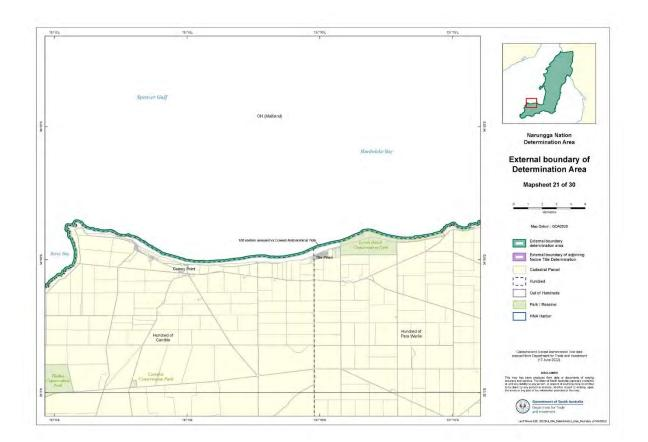


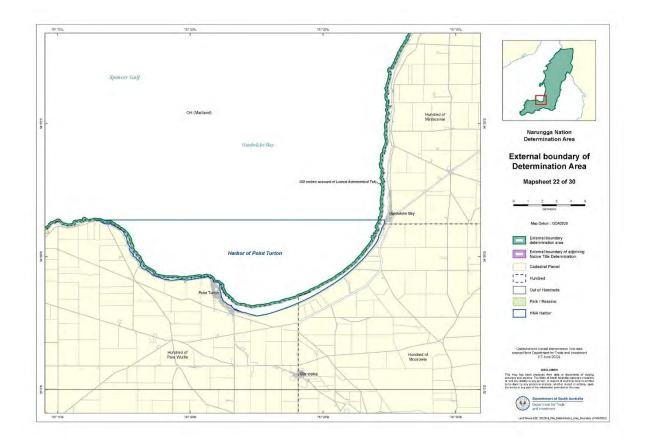
NNTR attachment: SCD2023/002 Schedule 2 - Part A, Map of the External Boundaries of the Determination Area Page 11 of 16, A4, 14/03/2023



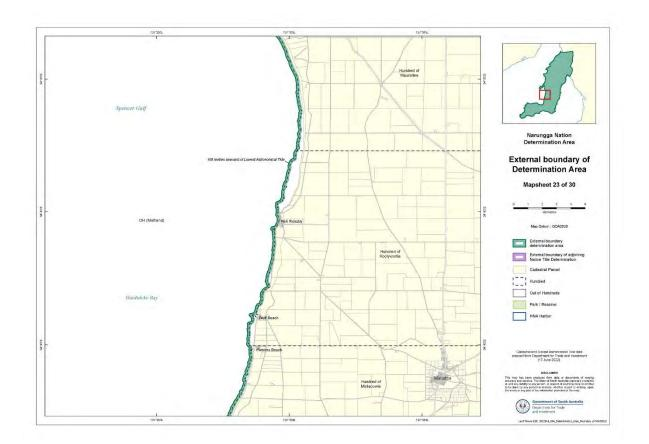


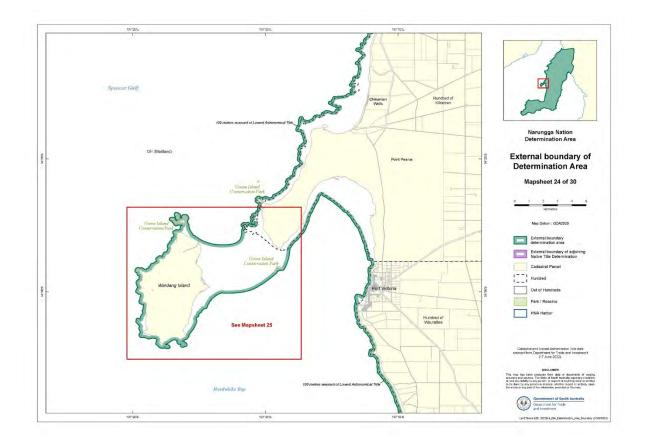
NNTR attachment: SCD2023/002 Schedule 2 - Part A, Map of the External Boundaries of the Determination Area Page 12 of 16, A4, 14/03/2023



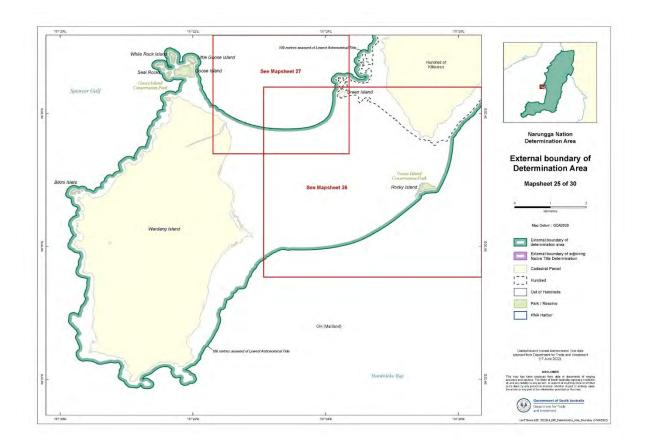


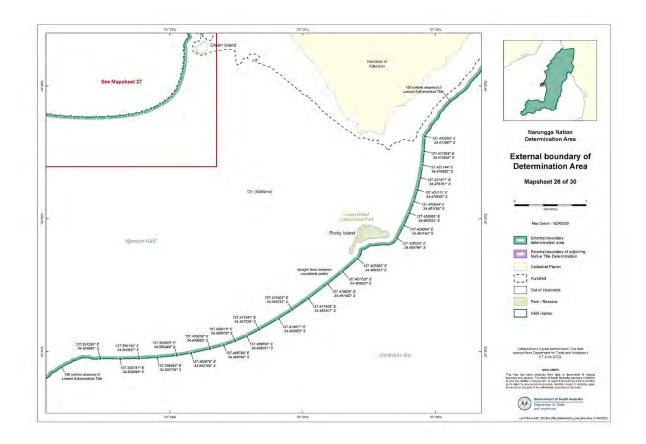
NNTR attachment: SCD2023/002 Schedule 2 - Part A, Map of the External Boundaries of the Determination Area Page 13 of 16, A4, 14/03/2023



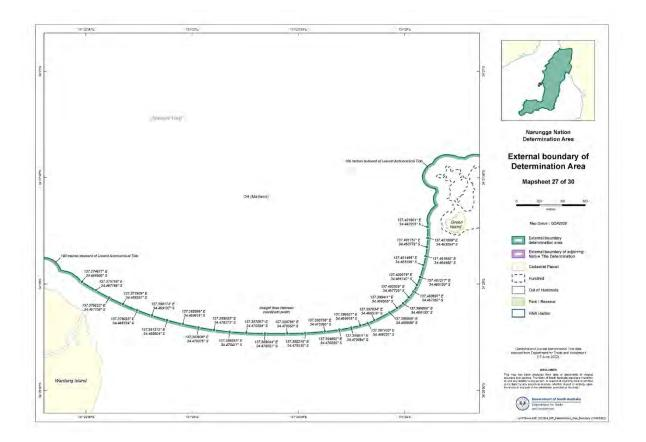


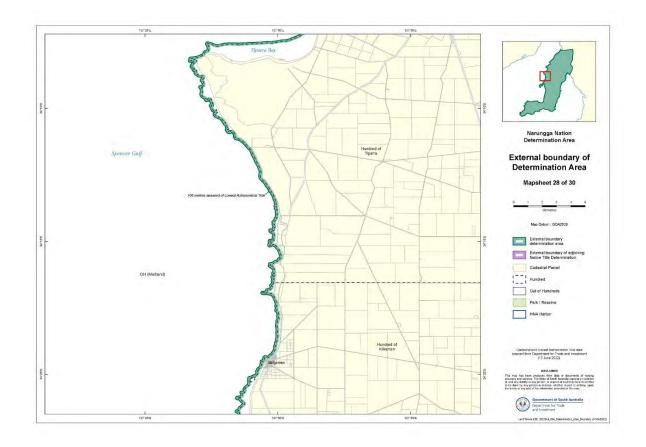
NNTR attachment: SCD2023/002 Schedule 2 - Part A, Map of the External Boundaries of the Determination Area Page 14 of 16, A4, 14/03/2023





NNTR attachment: SCD2023/002 Schedule 2 - Part A, Map of the External Boundaries of the Determination Area Page 15 of 16, A4, 14/03/2023





NNTR attachment: SCD2023/002 Schedule 2 - Part A, Map of the External Boundaries of the Determination Area Page 16 of 16, A4, 14/03/2023

